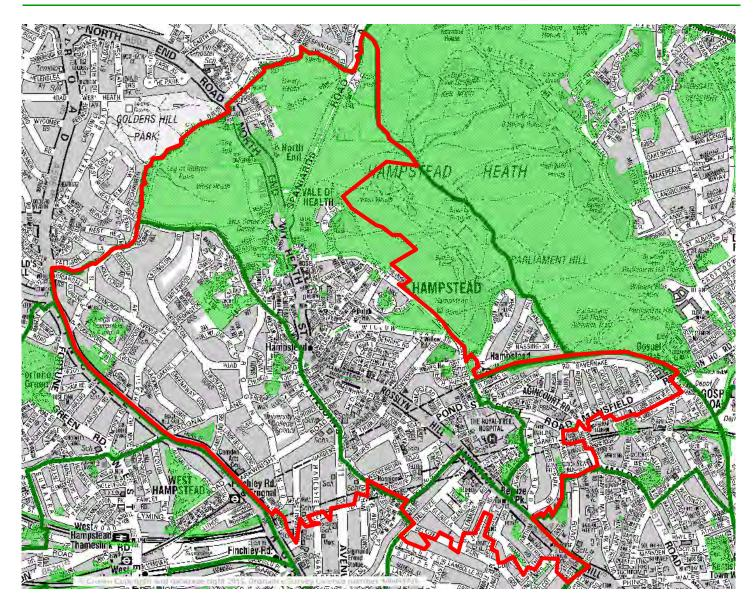
Hampstead





Population: 30,065 Land area: 385.346 hectares

November 2015

The maps contained in this document are used under licence A-Z: Reproduced by permission of Geographers' A-Z Map Co. Ltd. © Crown Copyright and database rights OS 100017302 OS: © Crown copyright and database rights 2016 OS 100019726

Strengths

Social

Population density is 78 people per hectare (Camden: 105.4pph)

88.9% do not have an illness or disability that limits day-to-day activity (Camden: 85.6%)

Economic

Economic activity at 74% (Camden: 68.1%)

Only 2.2% are economically inactive due to ill health/disability (Camden: 4.4%)

Average annual household income is £77,820 (Camden: £52,962)

Only 1% of economically active receiving Job Seekers' Allowance (Camden: 2.5%)

% of income deprivation is low at 7.1% (Camden: 19.1%)

% children livingpoverty is low at 9.8% (Camden: 36.6%)

% of older people living in deprivation is low at 14.1% (Camden: 30.8%)

Has a designated town centre

Health & Well-being

Mens' life expectancy is 83 years (Camden: 79 years)

Women's life expectancy is 88.2 years (Camden: 84 years)

Adults eating healthily at 51.3% (Camden: 41.6%)

Person's living in overcrowding: 10% (Camden: 20.2%)

Obese primary school children (Reception class) 6% (Camden: 10%)

Obese primary school children (Year 6) 15% (Camden: 21%)

Smoking prevalence at 15% (Camden: 20%)

Environment & Transport

Public green space per capita is 34.7 square metres (Camden: 24.5 sqm)

100% of homes have access to a metroplitan park

91.6% of homes have access to nature

Low annual air emmissions:

- Particulate matter (PM10) range: 19
- Nitrogen oxide (NOx) range: 59.8
- Nitrogen dioxide (NO2) range: 36.5

Knowledge, Skills & Experience

92.7% have a qualification (Camden: 87.3%)

98.7% of population can speak English well well or very well (Camden: 96.8%)

Community

Crimes rate is 71.7 per 1,000 residents (Camden 124.4 per 1,000)

Challenges

Society

Ageing population: over 65s make up 14% of population (Camden: 10.9%)

Economic

Jobs per capita of working age residents: 0.7 jobs (Camden: 2.1 jobs per capita) Limited child care at 0.16 places per child under 5 (Camden: 0.27 places)

Health & Well-being

Higher increased risk drinkers 10% (Camden: 7%)

Environment & Transport

Homes deficient access to regional park is 98.4%

Homes deficient in access to a local, small or pocket park is 46.9%

Public transport accessibility level score of 4.3 out of 8 (Camden 5.6)

Households with 2 or more cars or vans is 13.2% (Camden: 7.1%)

Knowledge, skills and experience

KS4 GCSE 5+ A*-C (inc English & Maths) 48.9% (Camden: 59.9%)

Community

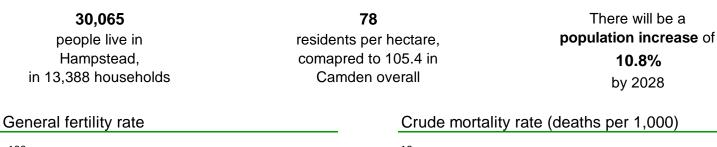
42.8% of under 5s are not registered with Early Years (Camden: 21%)

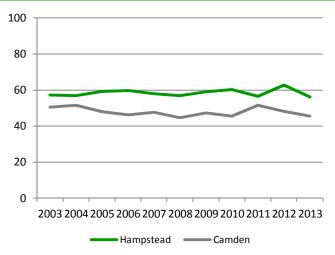
Multiple deprivation

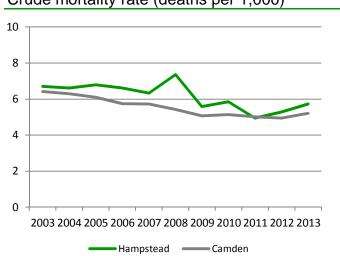
Lower super output areas* that fall within 10% most deprived in England (Hampstead = 19 LSOAs) Living environment deprivation (4 LSOAs)

* A lower super output area is a geography for the collection and publication of small area statistics. It has an average of roughly 1,500 residents and 650 households

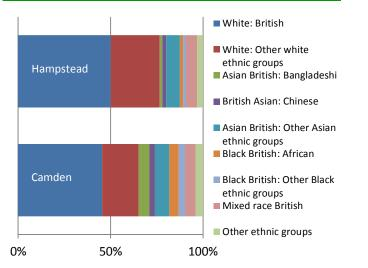
Social



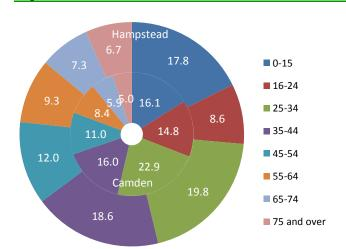




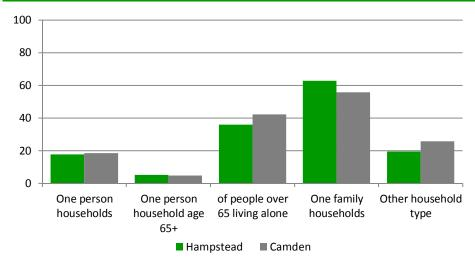
Ethnicity



Age



Households



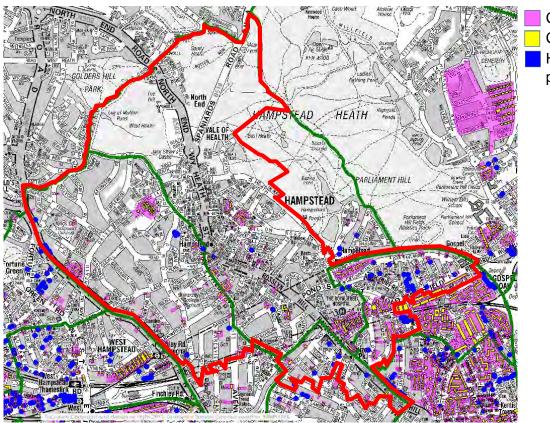
There are **3,233** families in Hampstead with dependent children and **5,828** dependent children

35.9%

of people aged over 65 live alone compared to 42.2% in Camden

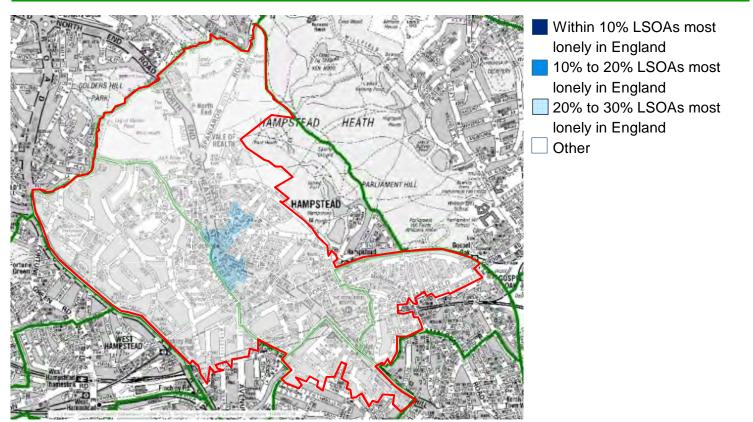
Social

Social housing



Council housing estateCouncil housing blockHousing association property

Probability of Ionliness for those aged 65 and over



The maps contained in this document are used under licence A-Z: Reproduced by permission of Geographers' A-Z Map Co. Ltd. © Crown Copyright and database rights OS 100017302 OS: © Crown copyright and database rights 2016 OS 100019726

Social

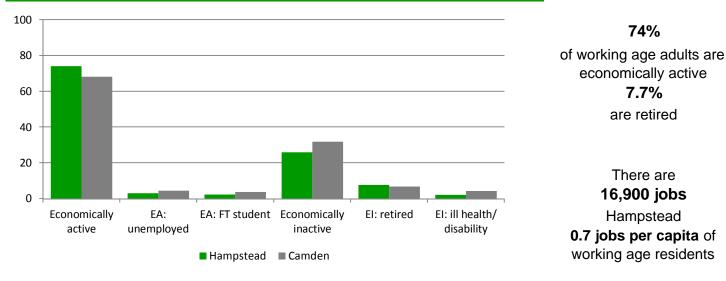
Significantly different							Camden range		
Significantly better	ad						Lowoot	Highoot	
	oste	Hampstead					Lowest	Highest	
Significantly worse	ami			(0	Ø	Variance	po	po	
	No.	%	% Camden	Less	More	Vari	N,hood	N'hood	
Population									
Total people	30,0)65					1,710 Highgate Hill	32,159 West Hampstead	
Population density people per hectare)	78	.0	105.4				10.9 Highgate Hill	182.3 Gospel Oak	
Gender									
% male	14559	48.4	48.9			-0.5	46.6 Dartmouth Park	55.5 Fitzrovia	
% female	15506	51.6	51.0			0.5	44.5 Fitzrovia	53.4 Dartmouth Park	
General Fertility Rate (Hampstead Town and Frognal & Fitzjohns v	vards), tre	nd data							
2003	346	57.2	50.5			6.7	N/A	N/A	
2004	342	56.9	51.5			5.4	N/A	N/A	
2005	350	59.2	48.0			11.2	N/A	N/A	
2006	362	59.7	46.2			13.5	N/A	N/A	
2007	344	57.9	47.6			10.3	N/A	N/A	
2008	346	56.9	44.6			12.3	N/A	N/A	
2009	361	59.0	47.3			11.7	N/A	N/A	
2010	364	60.3	45.5			14.8	N/A	N/A	
2011	339	56.5	51.5			5.0	N/A	N/A	
2012	342	62.7	48.2			14.5	N/A	N/A	
2013	316	56.2	45.5			10.7	N/A	N/A	
Crude Mortality Rate (Hampstead Town and Frognal & Fitzjohns w	ards) deat	ths per	1000, tre	nd data					
2003	156	6.7	6.4			0.3	N/A	N/A	
2004	154	6.6	6.3			0.3	N/A	N/A	
2005	158	6.8	6.1			0.7	N/A	N/A	
2006	154	6.6	5.7			0.9	N/A	N/A	
2007	147	6.3	5.7			0.6	N/A	N/A	
2008	171	7.4	5.4			1.9	N/A	N/A	
2009	130	5.6	5.1			0.5	N/A	N/A	
2010	136	5.8	5.1			0.7	N/A	N/A	
2011	115	4.9	5.0			-0.1	N/A	N/A	
2012	123	5.3	4.9			0.3	N/A	N/A	
2013	133	5.7	5.2			0.5	N/A	N/A	

Population increase						
2018	31660	5.3	8.8	-3.5	4.7 Belsize Park	28.9 Somers Town
2023	32478	8.0	12.6	-4.6	7.0 Belsize Park	42.4 Somers Town
2028	33301	10.8	16.1	-5.3	9.5 Belsize Park	47.4 Somers Town
Ethnic Group (Jan 2013)						
% White English/Welsh/Scottish/N Irish	15052	50.1	44.0	6.1	32.1 Somers Town	69.1 Highgate Hill
% White Irish	714	2.4	3.2	-0.8	1.9 Regents Park	5.3 Kilburn Priory
% White Gypsy/Irish Traveller	20	0.1	0.1	0.0	0.0	0.2 H. Hill, Cl'well
% White Other	7271	24.2	19.0	5.2	11.5 Gospel Oak	25.6 Belsize Park
% Mixed White & Black Caribbean	280	0.9	1.1	-0.2	0.4 Fitzrovia	2.0 Dartmouth Park
% Mixed White & Black African	158	0.5	0.8	-0.3	0.2 Hihggate Hill	1.5 Swiss Cottage
% Mixed White & Asian	758	2.5	1.8	0.8	1.1 Kings Cross, Som	3.6 Covent Garden
% Mixed Other	621	2.1	1.9	0.2	1.0 Holborn	2.4 Euston
% Asian British Indian	922	3.1	2.8	0.3	0.8 Gospel Oak	6.1 Fitzrovia
% Asian British Pakistani	171	0.6	0.7	-0.1	0.1 Highgate Hill	1.4 Swiss Cottage
% Asian British Bangladeshi	392	1.3	5.7	-4.4	0.1 Highgate Hill	18.9 Somers Town
% Asian British Chinese	608	2.0	2.9	-0.9	0.9 Parliament Hill &	8.6 Fitzrovia
% Asian British Other	1160	3.9	4.0	-0.2	1.1 Parliament Hill &	6.4 Fitzrovia
% Black British African	515	1.7	4.9	-3.2	0.6 Highgate Hill	8.6 Kings Cross
% Black British Caribbean	307	1.0	1.6	-0.6	0.2 Highgate Hill	2.6 Gospel Oak
% Black British Other	192	0.6	1.7	-1.1	0.5 Highgate Hill	2.8 Gospel Oak
% Other Ethnic Group Arab	240	0.8	1.6	-0.8	0.1 Highgate Hill	5.0 Kilburn Priory
% Any Other Ethnic Group	684	2.3	2.3	0.0	0.6 Highgate Hill	3.2 Fitzrovia
Country of birth						
% born outside the UK	12690	42.2	42.5	-0.3	26.3 Dartmouth Park	52.7 Swiss Cottage
% born in the EU	4086	13.6	13.0	0.6	9.1 Dartmouth Park	17.3 Fitzrovia
% born in other countries	8604	28.6	29.5	-0.9	17.3 Dartmouth Park	40.0 Swiss Cottage
Age (Jan 2013)						
% 0-15	5339	17.8	16.1	1.7	9.0 Covent Garden	21.4 Gospel Oak
% 16-24	2598	8.6	14.8	-6.1	6.8 Highgate Hill	38.8 Fitzrovia
% 25-34	5959	19.8	22.9	-3.0	12.6 Highgate Hill	31.5 West Hampstead
% 35-44	5583	18.6	16.0	2.6	12.9 Fitzrovia	19.2 Belsize Park
% 45-54	3594	12.0	11.0	1.0	8.0 Fitzrovia	15.4 Highgate Hill
% 55-64	2786	9.3	8.4	0.8	5.6 Fitzrovia	15.1 Highgate Hill
% 65-74	2181	7.3	5.9	1.4	4.0 Fitzrovia	11.8 Highgate Hill
% 75 and over	2025	6.7	5.0	1.7	2.7 Fitzrovia	7.7 Highgate Hill
Disability or Long Term health problem						
% day to day activities limited a lot	1560	5.2	7.0	-1.9	4.1 Highgate Hill	11.9 Gospel Oak
% day to day activities limited a little	1774	5.9	7.4	-1.5	5.3 Fitzrovia	10.0 Gospel Oak
% not limited	26731	88.9	85.6	3.4	78.1 Gospel Oak	90.4 Highgate Hill
	20101	0010	00.0	 0.4	. 5.1 000p010al	our righgate rin

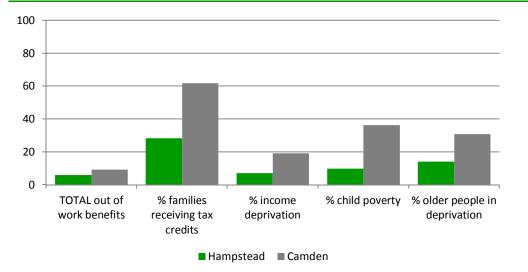
Disability							
Number of people with learning disabilities	30					N/A	N/A
Number of wheelchair users	319)				N/A	N/A
Number of people partially sighted	125	5				N/A	N/A
Number of people with hearing loss	32					N/A	N/A
Religion							
% Christian	10271	34.2	34.0		0.2	28.8 Fitzrovia	39.2 Gospel Oak
% Buddhist	353	1.2	1.3		-0.1	0.3 Highgate Hill	2.0 Fitzrovia
% Hindu	493	1.6	1.4		0.2	0.5 Dartmouth Park	3.2 Fitzrovia
% Jewish	3150	10.5	4.5		6.0	0.3 Somers Town	12.0 Highgate Hill
% Muslim	1268	4.2	12.1		-7.9	0.9 Highgate Hill	27.8 Somers Town
% Sikh	67	0.2	0.2		0.0	0.0 Camden NT, High	0.5 Fitzrovia
% Other religion	180	0.6	0.6		0.0	0.3 Holborn, S Town	1.0 Dartmouth Park
% of no religion	7811	26.0	25.5		0.5	17.2 Regents Park	37.2 Camden New Towr
% religion not stated	6472	21.5	20.5		1.0	17.4 Somers Town	26.9 Fitzrovia
Adult Lifestage: Age 16-75 and over							
% adults with no dependent children	16864	70.6	73.7		-3.0	64.2 Gospel Oak	86.7 Fitzrovia
% adults with dependent children	7019	29.4	26.3		3.0	13.3 Fitzrovia	35.8 Gospel Oak
Housing							
Number of dwellings	13,8	02				798 Highgate Hill	14972 West Hampstead
Number of households	13,3	88				722 Highgate Hill	15154 West Hampstead
Household composition (people)							
% one person households	5153	17.6	18.6		-1.0	12.3 Highgate Hill	27.7 Bloomsbury
% one person household age 65 and over	1509	5.2	4.8		0.4	3.8 Camden New Tov	8.0 Primrose Hill
% of people over 65 living alone		35.9	42.2		-6.3	21.8 Dartmouth Park	57.9 Kilburn Priory
% one family households	18344	62.8	55.7		7.1	36.4 Fitzrovia	67.8 Highgate Hill
% other household type (in a household with more than one family, share	5719	19.6	25.7		-6.1	17.5 Primrose Hill	35.1 Covent Garden
Families in households (families)							
% with dependent children in family (families)	3233	43.8	44.5		-0.7	33.1 Fitzrovia	55.8 Gospel Oak
Total number of dependent children (persons)	5,82	28				N/A	N/A
Lone parent households: 16-74 households							
% households that are lone parent households with dependent children	497	3.7	6.4		-2.7	2.7 Primrose Hill	19.1 Kilburn Priory
Lone parents of all with dependent children							
% of all people with dependent children that are lone parents	497	7.1	13.4		-6.3	3.8 Highgate Hill	19.5 Gospel Oak

Economic

Economic activity



Benefits and income



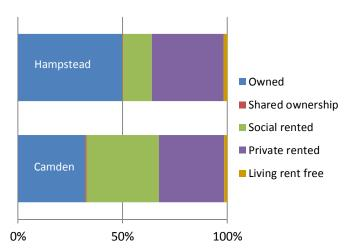
The average annual houshold income is £77,820

compared to £52,962 for Camden

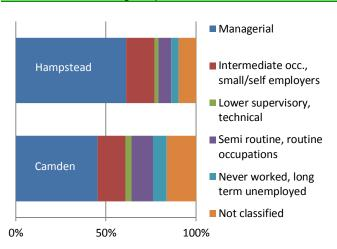
28.3%

of families are on tax credits compared to 61.8% for Camden families

Housing tenure

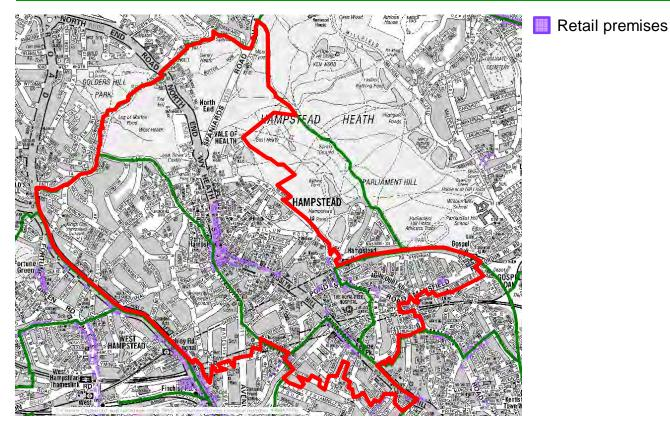


Socio-economic groups

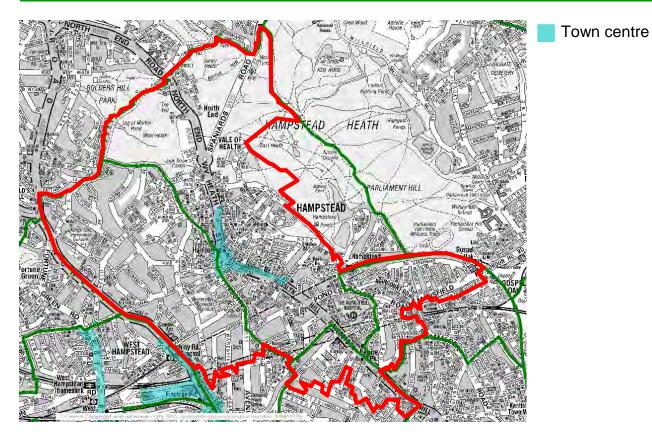


Economic

Retail presence



Designated town centre



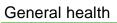
The maps contained in this document are used under licence A-Z: Reproduced by permission of Geographers' A-Z Map Co. Ltd. © Crown Copyright and database rights OS 100017302 OS: © Crown copyright and database rights 2016 OS 100019726

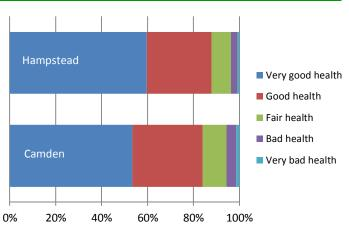
Economic

Significantly different							Camden range				
								Lowest		Highest	
Significantly better		5									
Significantly worse	Hamostead	%	% Camden	Less	More	Variance		hood		Nnood	
Economic Activity: Age 16-74											
% economically active	16802	74.0	68.1			5.9	51.7	Euston	75.9	Belsize Park	
% economically active: unemployed	719	3.2	4.5			-1.3	1.6	Highgate Hill	7.0	Gospel Oak	
% economically active: full time student	556	2.4	3.8			-1.4	1.7	Primrose Hill	8.5	Euston	
% economically inactive	5899	26.0	31.9			-5.9	24.1	Belsize Park	48.3	Euston	
% economically inactive: retired	1751	7.7	6.9			0.8	5.4	Camden NT	10.6	Primrose Hill	
% economically inactive: ill health/disability	501	2.2	4.4			-2.2	1.2	Highgate Hill	8.6	Gospel Oak	
Jobs											
Number of jobs	169	00					600	Highgate Hill	55,400	Bloomsbury	
Jobs per capita of persons of working age	0.	7	2.1			-1.4	0.2	Gospel Oak	19.1	Holborn	
Working hours											
% working part time	3272	20.5				-2.4		Belsize Park	64.3	Somers Town	
% working part time:men	1138	7.1	9.2			-2.1		Belsize Park	14.9	Somers Town	
% working part time: women	2134	13.4				-0.3	11.0	Holborn	22.4	Euston	
% working full time over 49 hours	4989	31.3				8.3	11.5	Somers Town	31.5	Primrose Hill	
% working 49+ hours men	3467	21.7				6.3	8.4	Somers Town	21.7	Hampstead	
% working 49+ hours women	1522	9.5	7.6			1.9	3.1	Somers Town	10.8	Primrose Hill	
Income											
MEAN Annual Household Income estimate	£77,		£52,962			24,858		Somers Town		Highgate Hill	
MEDIAN Annual Household Income estimate	£56,	251	£39,847			16,404	£23,520	Somers Town	£73,024	Highgate Hill	
Benefits claimants 16-74											
% receiving Job Seekers Allowance	175	1.0				-0.6		Highgate Hill		Somers Town	
% receiving ESA and Incapacity Benefit	665	4.0				-2.4		Highgate Hill		Gospel Oak	
% Ione parents receiving Lone Parent Allowance	110	22.1	26.8			-4.7		Highgate Hill		Somers Town	
% receiving other income related benefits	45	0.3				0.0		H. Hill, P'mnt Hill 8		Clerkenwell	
% TOTAL out of work benefits	995	5.9				-3.4		Highgate Hill		Somers Town	
% of families receiving tax credits	915	28.3	61.8			-33.5	5.3	Highgate Hill	91.0	Somers Town	

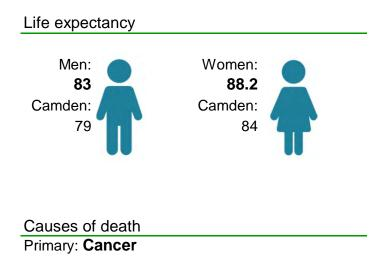
Income deprivation (Hampstead Town and Frognal & Fitzjohns wa									
% income deprivation	7.'	1	19.1		-12.0	7.1	Hampstead	34.4	Somers Town
% child poverty	9.8	8	36.3		-26.5	9.8	Hampstead	52.3	Kilburn Priory
% older people in deprivation	14.	.1	30.8		-16.7	14.1	Hampstead	49.1	Somers Town
Childcare availability									
Number of nurseries	8						N/A		N/A
Number of nursery places	34	7					N/A		N/A
Number of child minders	14	1					N/A		N/A
Number of childminding places	61						N/A		N/A
Childcare places per child under 5 (0-5)	2,615	0.16	0.27		-0.1	0.02	P'mnt Hill & Heath	1.1	Highgate Hill
Housing tenure (persons)									
% owned	14513	49.7	32.0		17.7	9.8	Euston	77.2	Highgate Hill
% shared ownership	75	0.3	0.6		-0.4	0.1	Clerkenwell	1.9	Kings Cross
% social rented	4067	13.9	34.7		-20.7	1.9	Highgate Hill	68.6	Somers Town
% rented from the council	3049	10.4	24.9		-14.5	1.4	Highgate Hill	55.7	Gospel Oak
% private rented	10009	34.3	31.1		3.1	14.5	Gospel Oak	49.9	Fitzrovia
% living rent free	552	1.9	1.6		0.3	1.0	W. Hampstead	3.3	Fitzrovia
Socio-economic group: 16-74									
% higher managerial, administrative and professional	6374	28.1	19.1		8.9	6.9	Euston, S. Town	29.9	Highgate Hill
% lower managerial, administrative and professional	7489	33.0	26.2		6.8	12.9	Euston	36.7	Highgate Hill
% intermediate occupations	1626	7.2	7.9	I	-0.8	4.9	Fitzrovia	9.7	Gospel Oak
% small employers and own account workers	1974	8.7	7.5		1.2	4.5	Fitzrovia	11.2	Highgate Hill
% lower supervisory and technical	475	2.1	3.4		-1.3	2.1	H'mpstd, H. Hill, R.	5.6	Gospel Oak
% semi-routine occupations	1004	4.4	7.2		-2.7	3.1	Highgate Hill	12.6	Gospel Oak
% routine occupations	617	2.7	4.8		-2.1	1.6	Highgate Hill	9.0	Gospel Oak
% never worked	691	3.0	5.9		-2.8	1.9	Highgate Hill	13.1	Somers Town
% long term unemployed	257	1.1	1.8		-0.7		Highgate Hill	2.9	Clerkenwell
% not classified	2194	9.7	16.3		-6.7	6.8	Primrose Hill	43.5	Fitzrovia

Health & Well-being

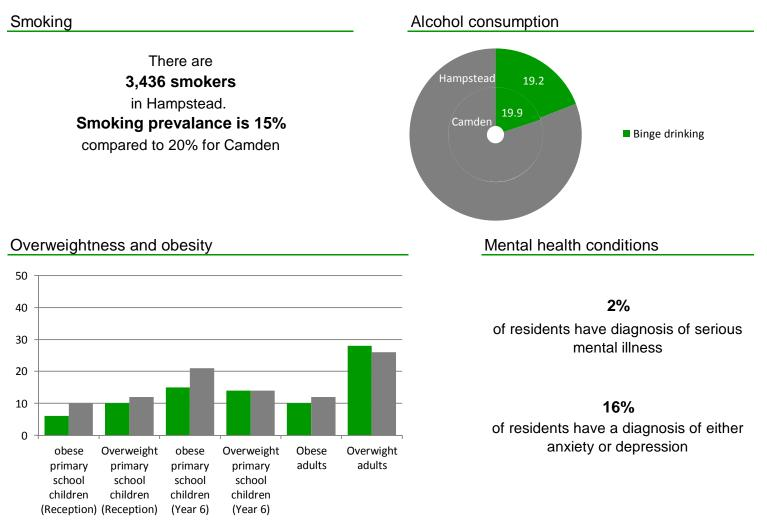




87.9% of residents rate their health as good or very good, compared to the Camden average (84%)



Secondary: Cardiovascular disease



■ Hampstead ■ Camden


Health & Well-being

Significantly different						Camden range				
Significantly better						Lowest	Highest			
Significantly better	ad									
Significantly worse	- Hampstead	Camden	Less	More	ariance	pood'N	pood'N			
Wellbeing	No %	%	Ľ	Σ	>	Z	Ż			
Level of life satisfaction	7.4	7.2			0.2	7.0	7.6 Highgate Hill			
Level of happiness	7.2	7.1			0.1	6.9	7.4 Highgate Hill			
Level of worthwhileness	7.6	7.4			0.2	7.2	7.8 Highgate Hill			
Life expectancy (Hampstead Town and Frognal & Fitzjohns w	vards)									
Men	83.0	79.0			4.0	76.1 K. Town ward	84.9 Belsize ward			
Women	88.2	84.0			4.2	79.4 K. Town ward	88.8 H&CG ward			
General health										
% very good health	17959 59 .				6.3	44.2 Gospel Oak	85.0 Primrose Hill			
% good health	8477 28.				-2.4	9.5 Primrose Hill	33.2 Covent Garden			
% fair health	2552 8 .				-1.9	4.4 Primrose Hill	14.5 Somers Town			
% bad health	806 2 .				-1.5	1.0 Primrose Hill	7.1 Gospel Oak			
% very bad health	271 0.	9 1.4			-0.5	0.0 Primrose Hill	2.8 G. Oak, S. Town			
Main causes of death										
Primary	Cancer					N/A	N/A			
Secondary	CVD					N/A	N/A			
Healthy eating (Hampstead Town and Frognal & Fitzjohns wa										
% of adults eating healthily	51.3	41.6			9.7	29.8 S. Town MSOA	51.3 Hampstead ward			
Overcrowding										
% person living in overcrowding	3017 10 .	0 20.2			-10.2	5.0 Highgate Hill	33.0 Somers Town			
Obesity										
% obese primary school children (Reception class)	28 6 .				-4.0	5.0 Dartmouth Park	16.0 Euston			
% overweight primary school children (Reception class)	43 10 .				-2.0	6.0 Euston	16.0 Gospel Oak			
% obese primary school children (Year 6)	40 15 .				-6.0	11.0 Camden NT	29.0 Euston			
% overweight primary school children (Year 6)	36 14 .				0.0	8.0 Dartmouth Park	22.0 Euston			
% obese adults	2101 10 .				-2.0	9.0 Bloomsbury	19.0 G. Oak, S. Town			
% overweight adults	5801 28.	0 26			2.0	17.0 Fitzrovia	32.0 Clerkenwell			

Alcohol consumption					
% adults binge drinking (H. Town and Frognal & Fitzjohns wards)	19.2	19.9	-0.7	12.3 S. Town MSOA	24.8 H&CG ward
% higher or increased risk drinkers	1787 10.0	7	3.0	3.0 Regents Park	12.0 Camden NT
Smoking prevalence and mortality					
Number of smokers	3,436			N/A	N/A
% smoking prevalence	15	20	-5.0	12.0 Fitzrovia, H. Hill	27.0 Gospel Oak
Average number of deaths from lung cancer or COPD	19.0			N/A	N/A
Rate of deaths lung cancer COPD per 1,000	1.1	0.8	0.3	0.6 Covent Garden	2.9 Euston
Average number of deaths from heart disease	19.7			N/A	N/A
Rate of deaths lung cancer COPD per 1,000	1.2	1.0	0.2	0.6 Clerkenwell, Holbor	2.2 Kilburn Priory
Mental health conditions					
% diagnosis of serious mental health illness	348 2.0	2	0.0	0.0 Fitzrovia	2.0
% diagnosis of either anxiety or depression	3616 16.0	15	1.0	6.0 Fitzrovia	19.0 Gospel Oak

Environment & Transport

Land



Access to parks and nature

46.9%

of homes in Hampstead have access to a local, small or pocket park

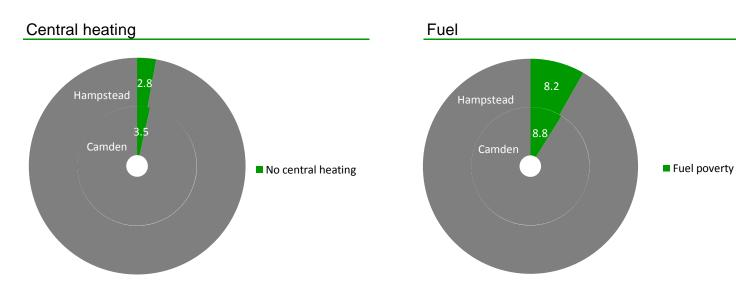
91.6% of homes in Hampstead have access to nature

Transport

Hampstead has an average **public transport accessibility level** score of **4.3** (out of 8)

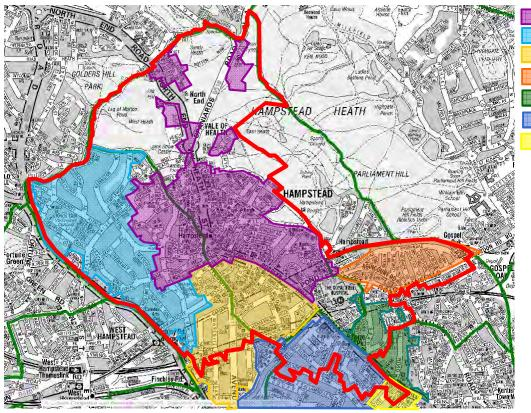
Main roads

The main roads in Hampstead are: Haverstock Hill Rosslyn Hill North End Road Finchley Road Fitzjohns Avenue



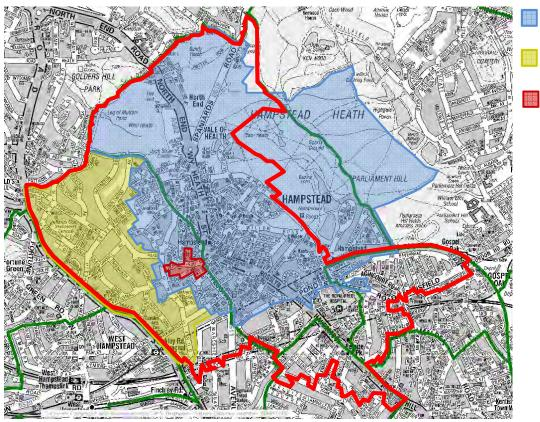
Environment and Transport

Conservation areas



Hampstead C.A.
Redington Frognal C.A.
Fitzjohns Netherhall C.A.
Mansfield C.A.
Parkhill C.A.
Belsize Park C.A.
Eton C.A.

Neighbourhood Planning Area and Forum



Hampstead
 Neighbourhood Forum
 Redington and Frognal
 Neighbourhood Forum
 Church Rown and Perrins
 Walk Neighbourhood Forum

The maps contained in this document are used under licence

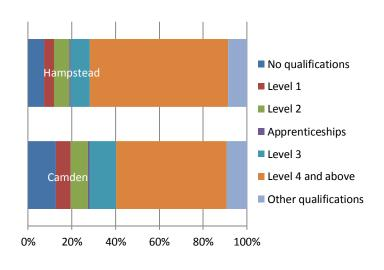
A-Z: Reproduced by permission of Geographers' A-Z Map Co. Ltd. © Crown Copyright and database rights OS 100017302 OS: © Crown copyright and database rights 2016 OS 100019726

Environment & Transport

Significantly different						Camd	len range
						Lowest	Highest
Significantly better	ad						
Significantly worse	Mucro Camden Mucro Camden		More	Variance	pood'N	pood'N	
	No %	%	Le	Š	Value	Ź	Ž
Land							
Total area (hectares)	385.346					33.599 Euston	385.346 Hamsptead
Land use					_		
Domestic gardens (hectares)	122.491					N/A	N/A
Public green space (hectares)	104.298					N/A	N/A
% of total land area that is public green space	27.1	24.8			2.3	1.6 Covent Garden	73.0 P'mnt Hill & Heath
Public green space per capita (square metres)	34.7	24.5			10.2	1.3 sqm Covent Garden	599.3 sqm Highgate Hill
Access to nature and parks (Hampstead Town and Fro)					
% homes deficient access to regional park	98.4					0.0	100.0
% homes deficient access to metropolitan park	0.0					0.0	16.7
% homes deficient access to district park	16.9					0.0	100.0
% homes deficient access to LSPP	53.1					0.0	65.7
% homes deficient access to nature	8.4					0.0	98.2
Transport							
Number of bus routes	13					N/A	N/A
Number of Underground stations	2					N/A	N/A
Number of Overground stations	3					N/A	N/A
% that travel to work by bicycle	783 3.4	6.5			-3.1	8.9 Dartmouth Park	2.2 Fitzrovia
Public transport accessibility level (PTAL) score	4.3	5.6			-1.3	2.8 Highgate Hill	8.0 H'brn, C. G'dn, C'wll
Number of cars or vans in the area	9,494					N/A	N/A
% households with 2 or more cars or vans	1772 13.2				6.1	0.6 Camden New Tow	34.9 Highgate Hill
Main roads	Haverstock Hill, Ro	osslyn Hill,	North Er	nd Road, Fi	inchley R	oad, Fitzjohns Avenue	
Annual air emmissions (Hampstead Town and Frognal							
Particulate matter (PM10) range	19.0					18.3 Highgate ward	21.5 H&CG ward
Nitrogen oxide (NOx) range	59.8					52.0 Highgate ward	92.2 H&CG ward
Nitrogen dioxide (NO2) range	36.5					33.8 Highgate ward	49.6 H&CG ward
Central heating and fuel							
% households with no central heating	369 2.8				-0.7	1.9 Highgate Hill	6.2 Holborn
% households in fuel poverty	1049 8.2	8.8			-0.6	7.0 Regents Park	14.5 Fitzrovia

Knowledge, Skills & Experience

Qualifications



Hampstead • Main language English Camden • Speak English well/ Camden • Cannot speak English/ speak English well 0% 50% 100%

English language proficiency

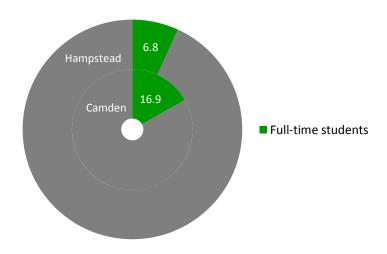
Work skills & experience

There are more working age residents employed in professional, scientific, technical activities than any other industry

The top work experience skills in Hampstead are functional management and directors

Full-time students

Industry

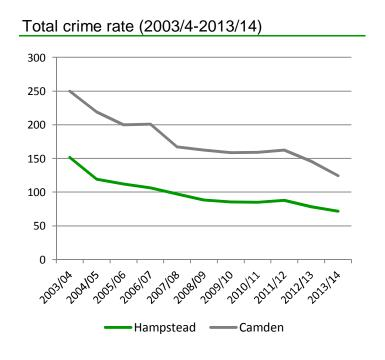


There are **2,053** full-time students living in Hampstead

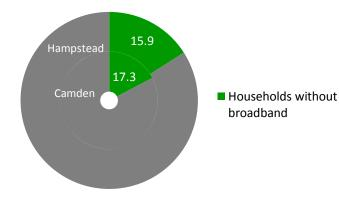
Knowledge, Skills & Experience

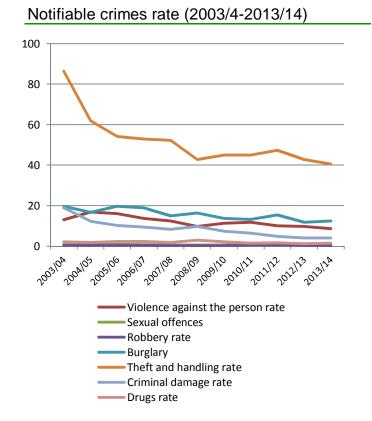
Significantly different								Camd	en range					
								Lowest		Highest				
Significantly better	ad													
Significantly worse	Hampste		Hampste		Hampstead		Camden	SS	ē	Variance		pood'N		pood'N
	No	%	%	Less	More	Val		4.N		L'N				
Qualifications: Age 16 and Over														
% with no qualifications	1796	7.3				-5.4	4.9	Highgate Hill	25.2	Gospel Oak				
% with Level 1: 4 O Levels/GCSEs/CSEs/NVQ Level 1	1142	4.6	6.8			-2.2	3.9	Fitzrovia		Gospel Oak				
% with Level 2: 5+ O Levels etc (A*-C), 1 A Level, NVQ Level 2	1730	7.0	7.8		[-0.8	4.9	Fitzrovia		Somers Town				
% on Apprenticeships	149	0.6	0.8			-0.2	0.4	Fitzrovia	1.4	Holborn				
% with Level 3: 2 A Levels, NVQ Level 3	2153	8.7	12.1		[-3.4	7.0	Primrose Hill	30.1	Fitzrovia				
% with Level 4 and above: Batchelors degree, Masters degree, PhD, N	15622	63.2	50.5		_ [12.6	26.7	Somers Town	65.2	Highgate Hill				
% with other qualifications: Vocational/work qualifications, foreign n-sp	2134	8.6	9.2			-0.6	5.5	Highgate Hill	12.5	Kilburn Priory				
Education (Hampstead Town and Frognal & Fitzjohns wards														
% achievening KS4 GCSE 5+ A*-C (inc English & Maths)	48.9)	59.9			-11.0	48.9	H. Town ward	69.1	R. Park Ward				
Proficiency in English: Age 3 and over														
% whose main language English	23496	81.9				5.4		Somers Town		Highgate Hill				
MLNE: % that speak English very well	3436	12.0			[-0.8		Highgate Hill		Covent Garden				
MLNE: % that speak English well	1375	4.8				-2.6		Highgate Hill		Somers Town				
MLNE: % that cannot speak English well	330	1.2				-1.6		Highgate Hill		Somers Town				
MLNE: % that cannot speak English	46	0.2	0.5			-0.3	0.0	Highgate Hill	1.1	Somers Town				
Full-time students														
Number of full time students	205							N/A		N/A				
% of residents that are full time students	6.8		16.9			-10.1	5.7	Primrose Hill	38.6	Euston				
Industry														
Top three industries residents employed (highest first)				echnical Activi	ities									
	Financial a													
	Human He	alth and	Social W	ork Activities										
Occupation														
Rank of top 5 work skills and knowledge (highest first)	Functional			ectors										
	Artistic, lite													
	Business, I	Researc	h and Adn	ninistration										
	Legal													
	Teaching a	and edu	cation											

Community safety



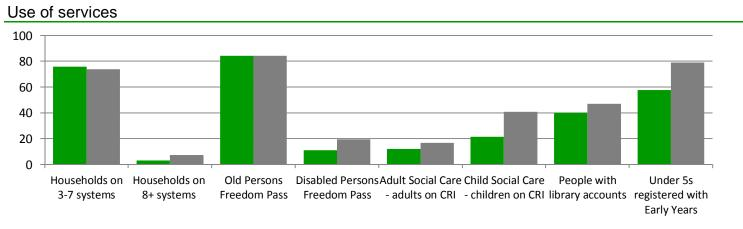
Digital inclusion





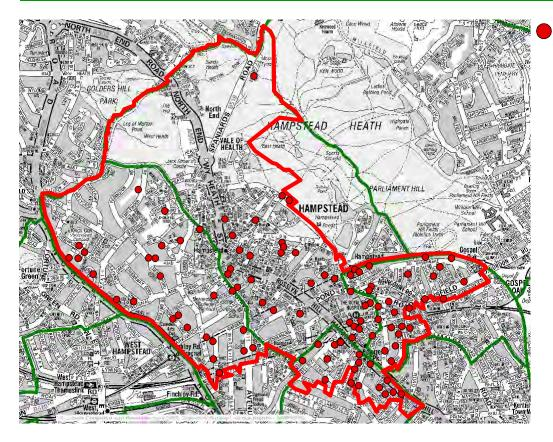
Caring responsibilities

There are **2,246 carers** in Hampstead equating to 7.5% of the population



■ Hampstead ■ Camden

Broadband non-adopting households



5 or more non-adopting households

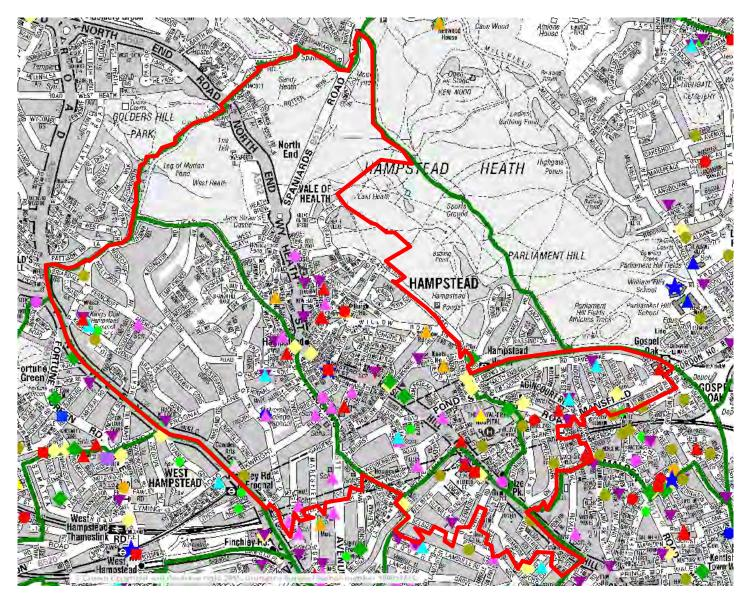
The maps contained in this document are used under licence A-Z: Reproduced by permission of Geographers' A-Z Map Co. Ltd. © Crown Copyright and database rights OS 100017302 OS: © Crown copyright and database rights 2016 OS 100019726

Crime rates 2003/4-2013/14 Hamsptead Town and Frognal & Fitzjohns wards

	2003/04	2004/05	2005/06	2006/07	2007/08	2008/09	2009/10	2010/11	2011/12	2012/13	2013/14
Crime rate	151.7	119.0	112.2	106.3	97.5	88.2	85.6	85.2	88.0	78.3	71.7
Violence against the person rate	13.1	16.9	16.0	13.6	12.4	9.7	11.3	11.8	10.1	9.8	8.7
Sexual offences	0.7	0.7	1.0	0.7	0.5	0.5	0.5	1.2	1.0	0.9	0.6
Robbery rate	0.4	0.4	0.5	0.3	0.2	0.3	0.2	0.6	0.5	0.5	0.3
Burglary	19.7	16.6	19.7	18.9	14.9	16.4	13.6	13.1	15.5	11.8	12.5
Theft and handling rate	86.4	61.9	54.1	52.8	52.2	42.7	44.9	45.0	47.3	42.8	40.5
Criminal damage rate	18.8	12.2	10.3	9.5	8.4	9.7	7.4	6.4	4.9	4.0	4.0
Drugs rate	2.1	1.8	2.2	2.3	1.8	2.9	2.1	1.5	1.7	1.1	1.6

Significantly different							Camden range			
Cignificantly, hotton							Lowest		Highest	
Significantly better	ad									
Significantly worse	Hampstead		Camden	ss Te	Variance		Nhood		pooq'N	
	No	%	%	Less More	Va		4 N		L'N	
Community safety (Hampstead Town and Frognal & Fitzjohn	s wards)						Ward		Ward	
Crime rate	72		124.4		-52		Belsize		CTwPH	
Violence against the person rate	9		20.2		-11.		Belsize		CTwPH	
Sexual offences	1		1.5		-0.		Belsize		Bloomsbury	
Robbery rate	0		4.1		-3.		H'mpst'd Town		Bloomsbury	
Burglary	12		13.6		-1.		Belsize		H&CG	
Theft and handling rate	41		67.1		-26		Gospel Oak		Bloomsbury	
Criminal damage rate	4		6.9		-2.		Belsize, Hampstea		H&CG	
Drugs rate	2		9.0		-7.	<mark>4</mark> 1.6	H'mpst'd Town	61.5	CTwPH	
Caring responsibilities							Neighbourh'd		Neighbourh'd	
Total number of carers	2,24						N/A		N/A	
% of residents that are carers	7.		7.9		-0.		Fitzrovia		P'mnt Hill & Heath	
% carers providing 1-19 hours unpaid care	1668	74.3	66.7		7.		Regents Park		Highgate Hill	
% carers providing 20-49 hours unpaid care	231	10.3	14.1		-3.		Highgate Hill		Clerkenwell	
% carers providing 50+ hours unpaid care	347	15.4	19.2		-3.	7 10.3	Highgate Hill	26.7	Somers Town	
Digital inclusion										
% households without broadband	2059	15.9	17.6		-1.	<mark>7</mark> 15.6	W. Hampstead	26.5	Somers Town	
Use of services										
% households on 3-7 systems	10127	75.6	73.7		2.		Fitzrovia		Dartmouth Park	
% households on 8 or more systems	423	3.2	7.4		-4.		Highgate Hill		Somers Town	
% citizens on 3-7 systems	6908	23.0	34.2		-11.		Fitzrovia		Somers Town	
% citizens on 8 or more systems	1	0.0	0.021		0.				Holborn	
% disabled people using accessible transport	5447	18.1	16.3		1.		Euston		Highgate Hill	
% older people using OPFP (Old Persons Freedom Pass)	4796	84.2	84.3		-0.		Gospel Oak		P'mnt Hill & Heath	
% disabled people using DPFB (Disabled Persons Freedom Pase	371	11.1	19.4		-8.		Highgate Hill		Camden NT	
% disabled people using Blue Badges	742	22.3	19.1		3.		Bloomsbury		Highgate Hill	
% adults on council's Adult Social Care system	2897	11.9	16.8		-4.		Highgate Hill		Somers Town	
% children on council's Child Social Care system	1230	21.3	40.7		-19		Highgate Hill		Holborn	
% people with library accounts	12064	40.1	47.1		-7.		Camden NT		Gospel Oak	
	1263	57.6	79.0		-21		Highgate Hill		Camden NT	

Community buildings



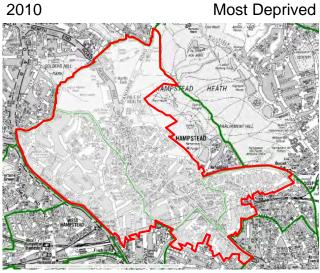
- Children's centre
- Community centre
- Day centre
- GP surgery
- Hall for hire
- Further/higher education
- Library
- Market
- Museum
- Pharmacist/chemist
- Places of worship
- Post office

Primary school
 Special school
 Secondary school
 Nursery school
 Independent school
 Job centre
 Police station
 Fire station
 Citizens Advice
 Leisure centre
 Tenants' and residents' hall/association

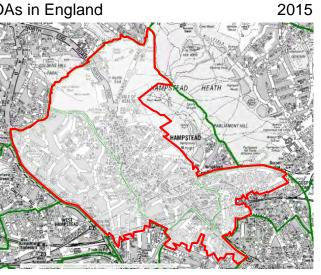
The maps contained in this document are used under licence

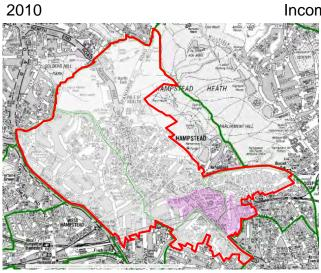
A-Z: Reproduced by permission of Geographers' A-Z Map Co. Ltd. © Crown Copyright and database rights OS 100017302 OS: © Crown copyright and database rights 2016 OS 100019726

- Within 10% most deprived in England
- 10% to 20% most deprived in England
- 20% to 30% most deprived in England
 - Not within most deprived 30% in England



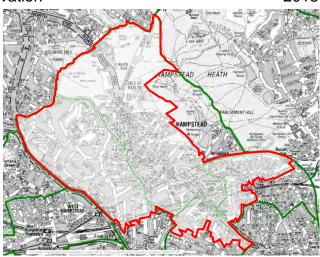
Most Deprived 30% LSOAs in England





Income Deprivation

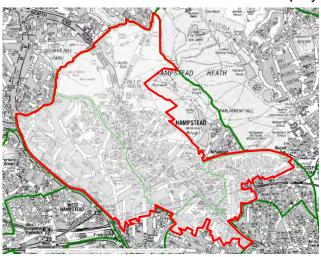
2015

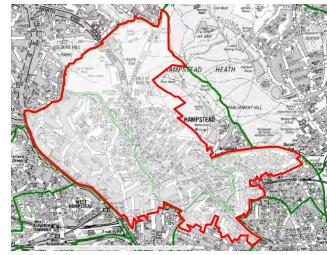


2010



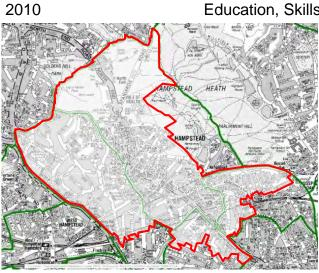




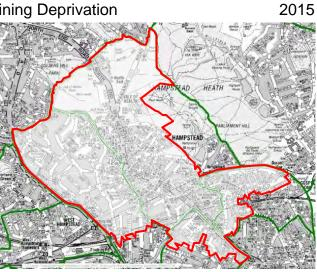


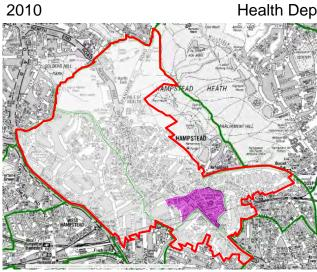
Within 10% most deprived in England

- 10% to 20% most deprived in England
- 20% to 30% most deprived in England
 - Not within most deprived 30% in England



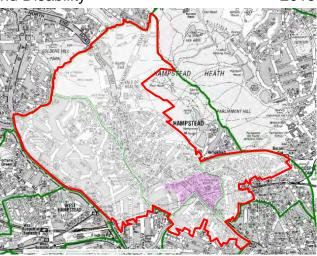
Education, Skills and Training Deprivation



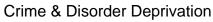


Health Deprivation and Disability

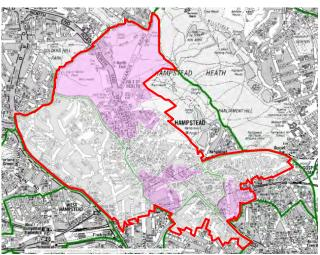
2015

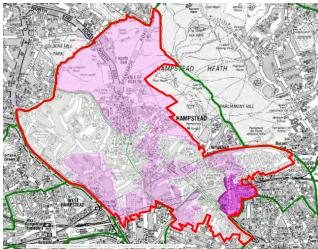


2010



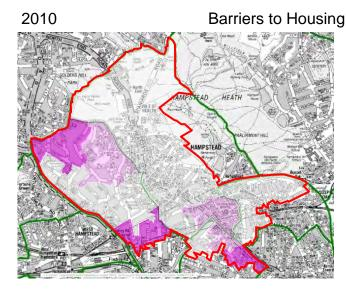


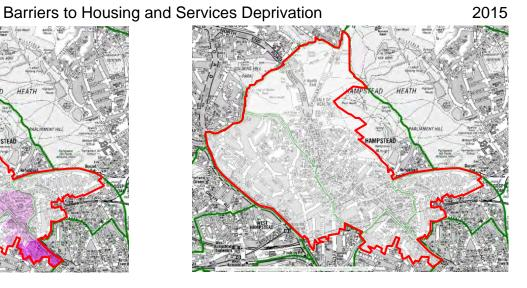


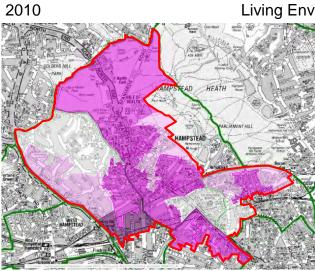


Within 10% most deprived in England

- 10% to 20% most deprived in England
- 20% to 30% most deprived in England
- Not within most deprived 30% in England

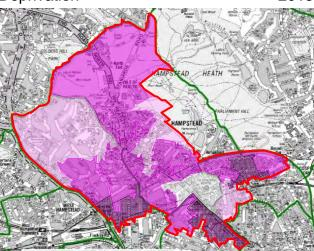






Living Environment Deprivation

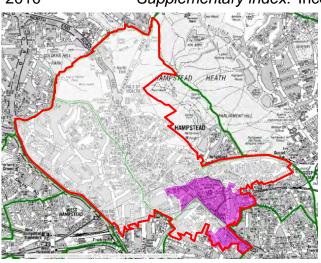
2015

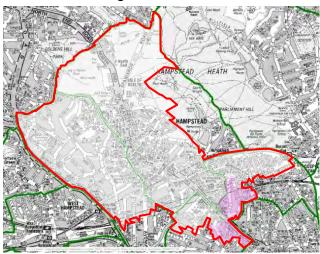




Supplementary index: Income Deprivarion Affecting Children

2015



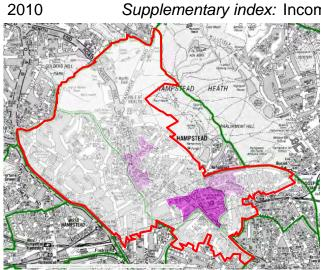




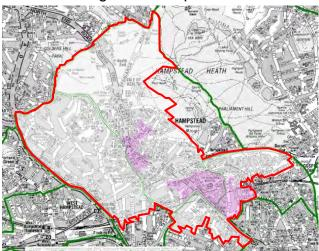
Within 10% most deprived in England

- 10% to 20% most deprived in England
- 20% to 30% most deprived in England
- Not within most deprived 30% in England

2015




Supplementary index: Income Deprivarion Affecting Older People



IMD: technical information

7 domains of deprivation: weighting



Technical definitions

Income domain
Adults and children in income support families
Adults and children in income based Jobseeker's Allowance families
Adults and children in Pension Credit (Guarantee) families
Adults and children in certain Child Tax Credit families
Asylum seekers receiveing subsitence/ accommodation support
Employment domain
Claimants of Jobseekers Allowance
Claimants of Incapacity Benefit
Claimants of Severe Disablement Allowance
Claimants of Employment & Support Allowance
Participants in New Deal for Under 25s
Participants in New Deal for 25+
Participants in New Deal for Lone Parents
Education, skills & training domain
Children:
KS2 attainment
KS3 attainment
KS4 attainment
Secondary school absence
Staying on in education
Entry to higher education
Skills:
Adult skills
Health and disability domain
Years potential life lost
Comparative illness and disability ratio
Acute morbidity
Mood or anxiety disorders

Crime domain
Recorded crime rates for the following composite indicators:
Burglary
Violence
Theft
Criminal damage
Barriers to housing and services domain
Geographical barriers:
Road distance to a GP, supermarket or convenience store, primary school, post office
Wider barriers:
Overcrowding
Housing affordability
Homelessness
Living environment domain
Indoors living environment:
Housing in poor condition
Housing without central heating
Outdoor living environment:
Air quality
Road traffic accidents

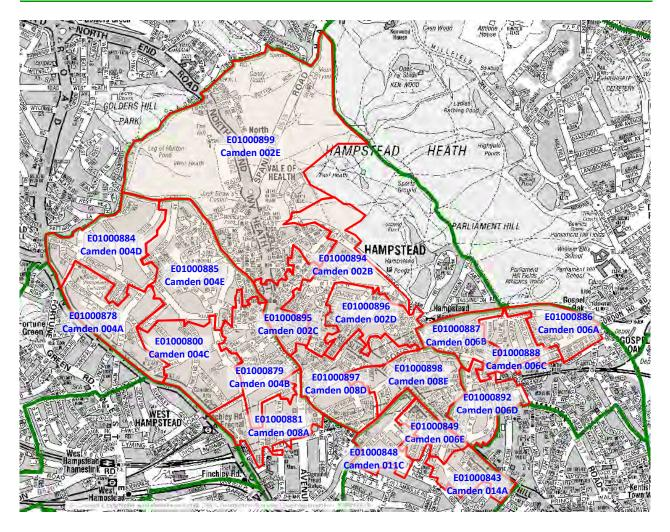
Community Services

Arts and crafts
Camden Arts Centre
Hampstead Community Centre
Hampstead School of Art
Children's activities
Brownies St Pancras 7th
Burgh House
Fleet Community Centre
Gospel Oak After School Club
Hampstead Community Centre
Heath Street Baptist Church
Mini Ps
St Luke`s Hampstead
St John`s Church
Community Centre
Burgh House
Fleet Community Centre
Hampstead Community Centre
Cultural services
2 Willow Road
Burgh House
Camden Arts Centre
Duncan R Miller Fine Art
Fenton House
Gallery Dikowski
Gallery K
Gildens Arts
Hampstead Museum
Heath Street Baptist Church
Hampstead School of Art
Hampstead Scientific Society
Keats Foundation
Livingstone Studio Co.
Locus Gallery Simbiosi Restaurant
Mexico Gallery
Merrifield Studios
Pentameters Theatre
R M Chamber
The Catto Gallery
The Hampstead Parish Church
The Printroom
Zebra One Gallery
Disabled people's services
Icandance
Drugs and alcohol advice
Rosslyn Hill Surgery

Exercise classes
Rosslyn Hill Unitarian Chapel
The Armoury
Ucs Active
Family support
Hampstead Group Practice
The Parent Infant Centre
Further/Adult Education
Camden Arts Centre
Hampstead School of Art
Good neighbours' scheme
Age UK Camden
Nw3 Good Neighbours` Scheme
Healthcare
Gospel Oak Health Centre
Hampstead Group Practice
Ian Charleson Day Centre
Rosslyn Hill Practice
The Keats Group Practice
The Park End Surgery
Homecare services
Mihomecare
Higher education
Hampstead School of Art
Learning disabilities services
Icandance
Icandance Library services
Icandance Library services Keats Community Library
Icandance Library services Keats Community Library Mental health services
Icandance Library services Keats Community Library Mental health services Fleet Counselling
Icandance Library services Keats Community Library Mental health services Fleet Counselling Gloucester House - The Tavistock Children`s Day Unit
Icandance Library services Keats Community Library Mental health services Fleet Counselling
Icandance Library services Keats Community Library Mental health services Fleet Counselling Gloucester House - The Tavistock Children`s Day Unit Mental Care of Older People Specialist Dementia Day Centre
Icandance Library services Keats Community Library Mental health services Fleet Counselling Gloucester House - The Tavistock Children`s Day Unit Mental Care of Older People Specialist Dementia Day Centre Philadelphia Association
Icandance Library services Keats Community Library Mental health services Fleet Counselling Gloucester House - The Tavistock Children`s Day Unit Mental Care of Older People Specialist Dementia Day Centre Philadelphia Association Rosslyn Hill Surgery Nursery care
Icandance Library services Keats Community Library Mental health services Fleet Counselling Gloucester House - The Tavistock Children's Day Unit Mental Care of Older People Specialist Dementia Day Centre Philadelphia Association Rosslyn Hill Surgery Nursery care Church Row Nursery
Icandance Library services Keats Community Library Mental health services Fleet Counselling Gloucester House - The Tavistock Children`s Day Unit Mental Care of Older People Specialist Dementia Day Centre Philadelphia Association Rosslyn Hill Surgery Nursery care
Icandance Library services Keats Community Library Mental health services Fleet Counselling Gloucester House - The Tavistock Children`s Day Unit Mental Care of Older People Specialist Dementia Day Centre Philadelphia Association Rosslyn Hill Surgery Nursery care Church Row Nursery Fleet Primary School
Icandance Library services Keats Community Library Mental health services Fleet Counselling Gloucester House - The Tavistock Children's Day Unit Mental Care of Older People Specialist Dementia Day Centre Philadelphia Association Rosslyn Hill Surgery Nursery care Church Row Nursery Fleet Primary School Forest School
Icandance Library services Keats Community Library Mental health services Fleet Counselling Gloucester House - The Tavistock Children's Day Unit Mental Care of Older People Specialist Dementia Day Centre Philadelphia Association Rosslyn Hill Surgery Nursery care Church Row Nursery Fleet Primary School Forest School Hampstead Activity Nursery
Icandance Library services Keats Community Library Mental health services Fleet Counselling Gloucester House - The Tavistock Children's Day Unit Mental Care of Older People Specialist Dementia Day Centre Philadelphia Association Rosslyn Hill Surgery Nursery care Church Row Nursery Fleet Primary School Forest School Hampstead Activity Nursery Hampstead Campus
Icandance Library services Keats Community Library Mental health services Fleet Counselling Gloucester House - The Tavistock Children's Day Unit Mental Care of Older People Specialist Dementia Day Centre Philadelphia Association Rosslyn Hill Surgery Nursery care Church Row Nursery Fleet Primary School Forest School Hampstead Activity Nursery Hampstead Campus Hampstead Hill School
Icandance Library services Keats Community Library Mental health services Fleet Counselling Gloucester House - The Tavistock Children's Day Unit Mental Care of Older People Specialist Dementia Day Centre Philadelphia Association Rosslyn Hill Surgery Nursery care Church Row Nursery Fleet Primary School Forest School Hampstead Activity Nursery Hampstead Campus Hampstead Hill School Little Acorns Nursery School
Icandance Library services Keats Community Library Mental health services Fleet Counselling Gloucester House - The Tavistock Children's Day Unit Mental Care of Older People Specialist Dementia Day Centre Philadelphia Association Rosslyn Hill Surgery Nursery care Church Row Nursery Fleet Primary School Forest School Hampstead Activity Nursery Hampstead Campus Hampstead Hill School Little Acorns Nursery School Maria Montessori Children's House
Icandance Library services Keats Community Library Mental health services Fleet Counselling Gloucester House - The Tavistock Children's Day Unit Mental Care of Older People Specialist Dementia Day Centre Philadelphia Association Rosslyn Hill Surgery Nursery care Church Row Nursery Fleet Primary School Forest School Hampstead Activity Nursery Hampstead Campus Hampstead Hill School Little Acorns Nursery School Maria Montessori Children's House New End Primary School
IcandanceLibrary servicesKeats Community LibraryMental health servicesFleet CounsellingGloucester House - The Tavistock Children's Day UnitMental Care of Older People Specialist Dementia Day CentrePhiladelphia AssociationRosslyn Hill SurgeryNursery careChurch Row NurseryFleet Primary SchoolForest SchoolHampstead Activity NurseryHampstead CampusHampstead Hill SchoolLittle Acorns Nursery SchoolMaria Montessori Children's HouseNew End Primary SchoolOak Tree Nursery
Icandance Library services Keats Community Library Mental health services Fleet Counselling Gloucester House - The Tavistock Children's Day Unit Mental Care of Older People Specialist Dementia Day Centre Philadelphia Association Rosslyn Hill Surgery Nursery care Church Row Nursery Fleet Primary School Forest School Hampstead Activity Nursery Hampstead Campus Hampstead Hill School Little Acorns Nursery School Maria Montessori Children's House New End Primary School Oak Tree Nursery Olivers Montessori Nursery School
Icandance Library services Keats Community Library Mental health services Fleet Counselling Gloucester House - The Tavistock Children's Day Unit Mental Care of Older People Specialist Dementia Day Centre Philadelphia Association Rosslyn Hill Surgery Nursery care Church Row Nursery Fleet Primary School Forest School Hampstead Activity Nursery Hampstead Hill School Little Acorns Nursery School Maria Montessori Children's House New End Primary School Oak Tree Nursery Olivers Montessori Nursery School Pater Piper Nursery

Rosary Roman Catholic School
St Mary`s School Hampstead Over 60s' activities and services
Age UK Camden Henderson Court Resource Centre
Fleet Community Centre
Hampstead Community Centre
Mental Care of Older People Specialist Dementia Day Centre
St Luke`s Hampstead
University of the Third Age in London
Pharmacy
Boots
Keats Pharmacy
Macey Chemists
Hampstead Heath Pharmacy
House of Mistry Ltd
Pharmacy Republic
Ritz Pharmacy
Village Pharmacy
Post Office
Belsize Park Post Office
Hampstead Branch Post Office
Primary School
Abacus Belsize Primary School
Christ Church School
Fleet Primary School
Fitzjohns Primary School
Gloucester House - The Tavistock Children`s Day Unit
Gospel Oak Primary School
Hampstead Parochial Church of England Primary School
New End Primary School
Rosary Roman Catholic School
St Luke's Church of England Primary School
St Dominic's Roman Catholic Primary School
St Mary`s School, Hampstead
Sexual health advice
Hampstead Group Practice
Marlborough Clinic – Royal Free Hospital
Ritz Pharmacy
Rosslyn Hill Surgery
Training courses
Age UK Camden
Parent Infant Centre
Philadelphia Association
WAC Arts
Youth club
St Luke`s Hampstead

Appendix: Lower Super Output Areas



LSOA code	LSOA name
E01000800	Camden 004C
E01000843	Camden 014A
E01000848	Camden 011C
E01000849	Camden 006E
E01000878	Camden 004A
E01000879	Camden 004B
E01000881	Camden 008A
E01000884	Camden 004D
E01000885	Camden 004E
E01000886	Camden 006A
E01000887	Camden 006B
E01000888	Camden 006C
E01000892	Camden 006D
E01000894	Camden 002B
E01000895	Camden 002C
E01000896	Camden 002D
E01000897	Camden 008D
E01000898	Camden 008E
E01000899	Camden 002E

The maps contained in this document are used under licence

A-Z: Reproduced by permission of Geographers' A-Z Map Co. Ltd. © Crown Copyright and database rights OS